

#### Leon County Department of Development Support and Environmental Management

Street Naming Notification Information for Leon County And The City of Tallahassee, FL.

January through March 2019





Leon County Department of Development Support and Environmental Management



DATE: April 10, 2019

TO: Distribution List

FROM: Lisa Scott, Addressing Program Coordinator

<u>SUBJECT:</u> Notice of New Street Names and Street Renames for Leon County and The City of Tallahassee Florida for January through March 2019.

The Department of Development Support and Environmental Management has approved this information packet for both Leon County and the City of Tallahassee. A location map of each street has also been included for reference.

Leon County Newly Assigned Street Name Notifications

Located in *Brookside Village subdivision* – In Township and Section 11-19, 1N 1E – The following streets are public and paved:

- 1. Village Ridge Way Address range is: 5800 5901.
- 2. Village Ridge Ln. Address range is: 5700 5789.

Located *in Camellia Oaks Subdivision* - In Township and Section 11-23, 1N 1E. The following *private* street names are approved (FDOT approved the connection to Mahan Dr., for this development):

- 1. Camellia Oaks Ave. Address range is: 200 260.
- 2. Oak Run Ln. Address range is: 4200 4260.
- 3. Terebinth Trl. Address range is: 4300 4377.
- 4. Dahlonega Dr. Address range is: 300 325.
- 5. Tea Blossom Pl. Address range is: 400 430.
- 6. Karcher Ave. Address range is: 500 535.
- 7. Winter Blossom Way Address range is 625-630.

Located in the *Retreat at Mahan* Subdivision – In Township and Section 11-24, 1N 1E. The following streets are public and paved:

- 1. Old Retreat Way Address range is: 5200-5280.
- 2. Royal Fern Cir. Address range is: 5147 5204.
- 3. Spirit Rock Pl. Address range is: 5351 5376.
- 4. Drifting Sand Trl. Address range is: 610-628.

Located in *Green Acres at Pedrick Subdivision* – In Township and Section 11-24, 1N 1E. The following streets are public and paved:

- 1. Cherry Blossom Cir. Address range is: 5600-5614.
- 2. Cherry Blossom Way Address range if: 1550 1579.

Located in *Bannerman Residential Subdivision* - In Township and Section 14-22, 2N 1E. The following streets are public and paved:

- 1. Magazine St. Address range is: 6800 6900.
- 2. Gentilly St. Address range is: 3010-3030.
- 3. Carandolet Ln. Address range is: 6700 6740.
- 4. Old Algiers Ln. Address range is: 3040 to 3080.
- 5. Magazine Cir. Address range is: 3100 3330.
- 6. Harahan St. Address range is: 6600 6615.
- 7.

Located in *Ella Mae Harris 2.1.9 Family Heir* Development – In Township and Section 15-02 – 2N 2E. *Honey May Pl*. The road is private and unpaved, with an address range of 9350 9500.

Located in the *Summerfield Residential* Subdivision – In Township and Section 21-05, 1N 1W. The following streets are public and paved:

- 1. Summerfield Dr. Address range: 4400-4500.
- 2. Bizzy Ln. Address range is: 4300 4321.
- 3. Arbor Dr. Address range is 3800 3890.
- 4. Skyview Dr. Address range is: 3278-3369
- 5. Arbor Ln. Address range is: 4600-4606.
- 6. Mary Owen Rd. Address range is: 4500-4560.
- 7. Ella Dr. Address range is: 3900 3961.
- 8. Honeymoon Ct. Address range is: 4360-4382.

#### Leon County Street Name Clarification Notices

Located in Township and Section 21-13, 1N 1W - Sandy Dr., *Extension* – This roadway has been extended across Sandy Ct. The newly extended section is private and unpaved. The address range has been increased and is now 500 - 940.

Leon County Rescinded Street Name Notices

Located in *Millstone Farms Unrecorded* – In Township and Section 14-21, 2N1E - Effective immediately "*Jessie's Rosemary Rd*" is rescinded due to non-development.

Page 2



The City of Tallahassee Street Notifications

Please contact the City of Tallahassee Growth Management Department at (850) 891-7100 regarding address ranges for streets under the COT jurisdiction.

Located in the Conversation at *Killearn Subdivision* – The following street names have been approved - In Township and Section 11-11-03, N1 1E. All streets are public and paved.

- 1. Players Ln. Suffix changed from Circle to Lane to reflect the existing road alignment.
- 2. Arnies Aly.
- 3. Jones Ave.
- 4. Golden Bear Ct.
- 5. Hogan Hill Ct. Suffix changed from Circle to Court to reflect the existing road alignment.
- 6. Trevino Ter.
- 7. Els Place Dr.

Located in the new *Hammock at Oak Grove* – The following street names are approved - In Township and Section 14-04 and 07, 2N 1E. All streets are public and paved.

- 1. Knotted Pine Dr.
- 2. Castle Pine Dr.
- 3. Knotted pine Ln.
- 4. Hickory Branch Trl.

Located in *Portland Avenue Townhome Development* – In Township and Section 21-15, 1N 1W – The following street name is approved *Colton Ct*. The street is public and paved.

### City of Tallahassee Rescinded Street Notification

Located in Township and Section 11-05, 1N 1E - "Joshua Ct" has been rescinded - Effective immediately due to the abandonment resolution No. 18-R-21. All street signs associated with this street name should be removed by the appreciate government agency.

Located in Township and Section 41-13, 1S 1W - "Zazu Dr" has been rescinded – Effective immediately due to non-development of the Woodville Condominiums.



## New Street Name Notification Map for Leon County FL.

Leon County Department of Development Support and Environmental Management Development Services Division



Drawn by Leon County Addressing Staff March 2019 Renaissance Center 2nd Floor 435 N. Macomb St. Tallahassee, FL 3230, Phone: (850) 606-1300 Fax:(850) 606-1301 Brookside Village Subdivision Located in Township and Section 11-19, 1N 1E

VILLAGE RIDGE WAY - the address range is 5800 - 5901
VILLAGE RIDGE LANE - the address range is 5700 - 5789

All streets are public and paved with a signage fee due to LC/PW Department. For more information on signage call (850) 606-1400



TE: This product has been compiled from the most accurate source data from Leon County, the City of Tallahassee, and the Leon County Property Appraiser's Office. However, this product is for reference purposes only and is not to be construed as a legal document or survey instrument. Any reliance on the information contained herein is at the user's own risk. Leon County, the City of Tallahassee, and the Leon County Property Appraiser's Office assume no responsibility for any use of the information contained herein or any loss resulting therefrom.





Camellia Oaks Subdivision Located in Township and Section 11-23, 1N 1E

- 1. Camellia Oaks Ave. Address range is: 200-260. 4.
- 2. Oak Run Ln. Address range is: 4200-4260.
- 3. Terebinth Trl. Address range is: 4300-4337.
- . 4. Dahlonega Dr. -Address range is: 300-325.
- 5. Tea Blossom Pl. Address range is: 400-430.
- 6. Karcher Ave. Address range is: 500-535.
- 7. Winter Blossom Way Address range is: 625-630.

All streets are private and paved. For information on street sign fees and posting contact the Leon County Sign Shop Division at (850) 606-4200.





Drawn by Leon County Addressing Staff March 2019

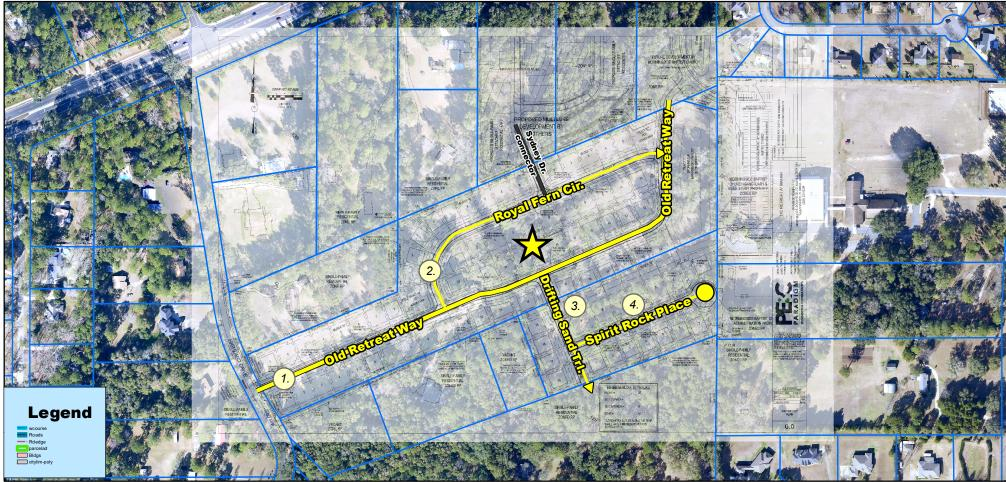
Renaissance Center 2nd Floor 435 N. Macomb St.

Tallahassee, FL 3230,

Phone: (850) 606-1300 Fax:(850) 606-1301

### New Street Name Notification Map for Leon County FL.

Leon County Department of Development Support and Environmental Management Development Services Division



### Retreat at Mahan Subdivision - Located in Township and Section 11-24, 1N 1E

- 1. Old Retreat Way the address range is: 5200-5280.
- 2. Royal Fern Cir the address range is: 5147-5204.
- 3. Drifting Sand Trl the address range is: 610-628.
- 4. Spirit Rock Pl the address range is: 5351-5376.

TE: This product has been compiled from the most accurate source data from Leon Courty, the City of Talahases, and the Leon Courty Property Appriaser's Office. However, this product is for reference purposes only and is not be construct as a single document or survey instrument. Any releance on the information contained herein is at the user's own risk. Leon Courty, the City of Talahases, and the Leon Courty Progent's Appraise? Office assume no responsibility for any use of the Information contained herein or any loss resoluting therefrom.

All streets are public and paved with a signage fee due to LC/PW Department. For more information on signage call (850) 606-1400



New Street Name Notification Map for The City of Tallahassee FL.

Leon County Addressing Unit Department of Development Support and Environmental Management



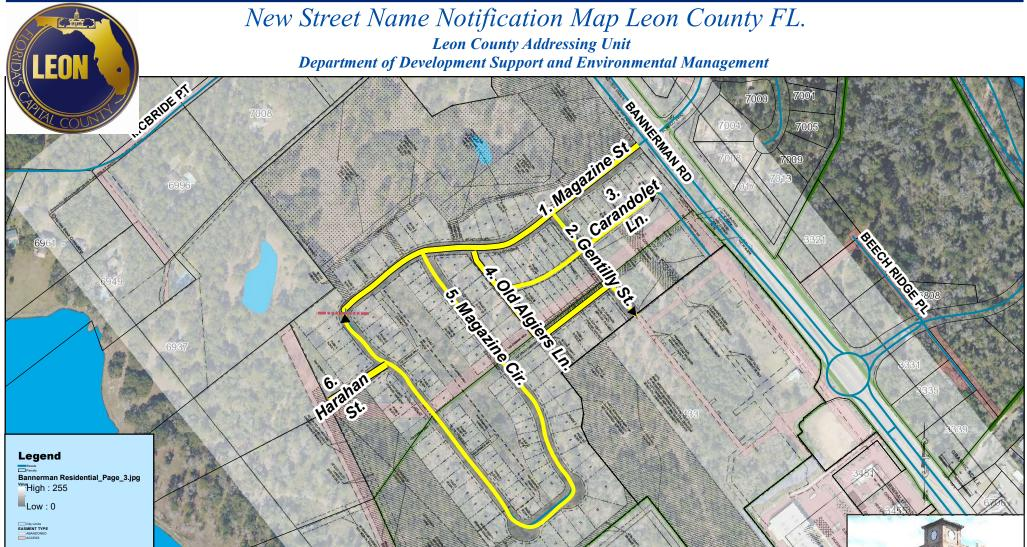


TE: This product has been compiled from the most accurate source data from Loon Courty, the City of Talibahassee, and the Loon County Property Appraiser's Office. However, this product is for reference purposes only and is not to be construed as a legal document or survey instrument. Any reliance on the information contained herein is at the user's own risk. Leon County, the City of Talibahassee, and the Leon County Property Appraiser's Office assume no responsibility for any use of the information contained herein and or any loss resulting therefrom. Green Acres at Pedrick Subdivision Located in Towhship and Section 11-24, 1N 1E

- 1. Cherry Blossom Way Address range is: 5600-5614.
- 2. Cherry Blossom Cir. Address range is: 1550-1579.

The streets are public and paved. Street Sign fees are due to LC Public Works Sign Shop. For more information contact the LC Sign Shop at (850) 606-1400.





#### Bannerman Residential Subdivision - Located in Township and Section 14-22, 2N 1E



TE: This product has been compiled from the most accurate source data from Leon County, the City of Tallahassee, and the Leon County Property Appraiser's Office. However, this product is for reference purposes only and is not to be construed as a legal document or survey instrument. Any reliance on the information contained herein is at the user's own risk. Leon County, the City of Tallahassee, and the Leon County Property Appraiser's Office assume no responsibility for any use of the information contained herein or any loss resulting therefrom.

- 1. Magazine St. Address range is: 6800 to 6900.
- 2. Gentilly St. Address range is: 3010-3030
- 3. Carandolet Ln. Address range is: 6700 to 6740.
- 4. Old Algiers Ln. Address range is: 3040 to 3080.
- 5 Magazine Cir. Address range is: 3100 to 3350.
- 6. Harahan St. Address range is: 6600 6615.

The streets are public and paved. Street Sign fees are due to LC Public Works Sign Shop. For more information contact the LC Sign Shop at (850) 606-1400.





# New Street Name Notification Map for Leon County FL.

Leon County Addressing Unit Department of Development Support and Environmental Management



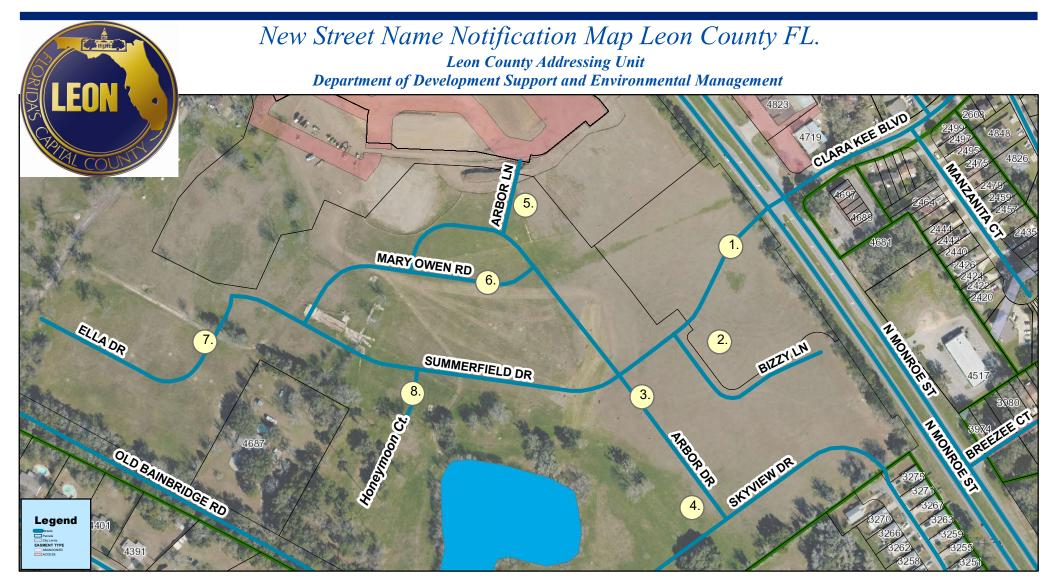


TE: This product has been complet from the most accurate source data from Leon County, the Cty of Talahassee, and the Leon County Property Appriaser's Office. However, this product is for reference purposes only and is not be construed as a legal document or survey instrument. Any reliance on the information contained herein is at the user's own risk. Leon County, the Cty of Talahassee, and the Leon County Property Appriaser's Office assume no responsibility for any use of the information contained herein or any loss resulting thereform. *Ella Mae Harris 2.1.9 Family Heir Located in Township and Section 15-02, 2N 2E.* 

> Honey Mae Pl . The address range is: 9350 - 9500

*The street is private and paved with a signage fee due to LC/PW Department. For more information on signage call (850) 606-1400* 





### Summerfield Residential Subdivision - Located in Township and Section 21-05, 1N 1W.

- 1. Summerfield Dr. Address range is: 4400 4500. 5 Arbor Ln. Address range is: 4600-4606.
- 2. Bizzy Ln. Address range is: 4300-4321.
- 3. Arbor Dr. Address range is: 3800 3890.
- 4. Skyview Dr. Address range is: 3275 3280.
- 6. Mary Owen Rd. -Address range is: 4500-4560.
- 7. Ella Dr. Address range is: 3900 3961.
- 8. Honeymoon Ct. Address range is: 4360-4382.

Drawn by Leon County Addressing Staff March, 2019 Renaissance Center 2nd Floor 435 N. Macomb St. Tallahassee, FL 3230, Phone: (850) 606-1300 Fax:(850) 606-1301



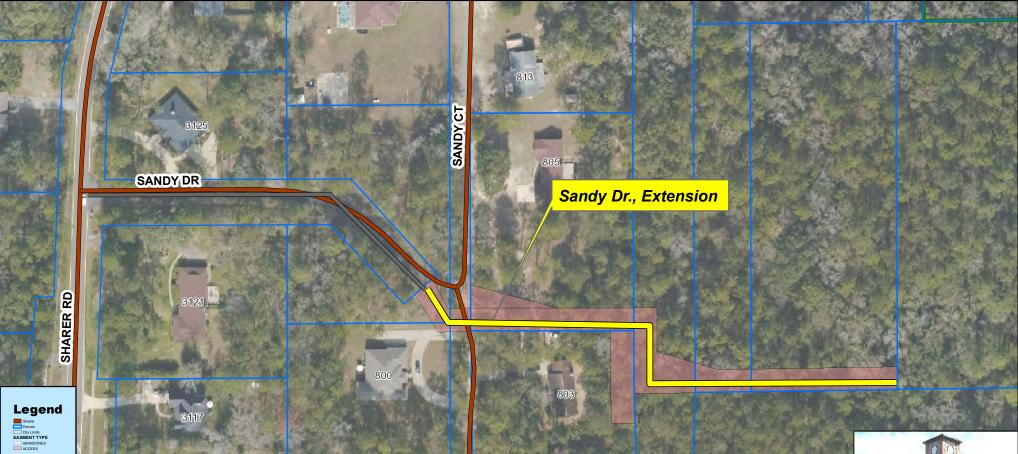


The streets are public and paved. Street Sign fees are due to LC Public Works Sign Shop. For more information contact the LC Sign Shop at (850) 606-1400.





Street Name Clarification Map for Leon County FL. Leon County Addressing Unit Department of Development Support and Environmental Management





TE: This product has been compiled from the most accurate source data from Leon County, the City of Tailahassee, and the Leon County Property Appraiser's Office. However, this product is for reference purposes only and is not to be construed as a legal document or survey instrument. Any reliance on the information contained herein is at the user's own risk. Leon County, the City of Tailahassee, and the Leon County Property Appraiser's Office assume no responsibility for any use of the information contained herein or any loss resulting therefrom. Located in Township and Section 21-13, 1N 1W

### Sandy Dr., Extended

With an address range of 500 -940. This road has been extended based on a new development approved. The extension is private and unpaved.

This segment of street is private and unpaved with a signage fee due to LC/PW Department. For more information on signage call (850) 606-1400





## Leon County FL Rescinded Street Name Notification Map

Leon County Addressing Unit Department of Development Support and Environmental Management





TE: This product has been compiled from the most accurate source data from Leon County, the City of Tallahassee, and the Leon County Property Appraiser's Office. However, this product is for reference purposes only and is not to be construed as a legal document or survey instrument. Any reliance on the information contained herein is at the user's own risk. Leon County, the City of Tallahassee, and the Leon County Property Appraiser's Office assume no responsibility for any use of the information contained herein or any loss resulting therefrom. Millstone Farms Unrecorded Located in Township and Section 14-21, 2N 1E

### Jessies Rosemary Rd - Rescinded.

Due to non-development of this roadway the name is rescinded effective immediately.

This street sign is to be removed by the appropriate government agency. For information on the removal of this street sign contact the Leon County Sign Shop Division at (850) 606-4200.





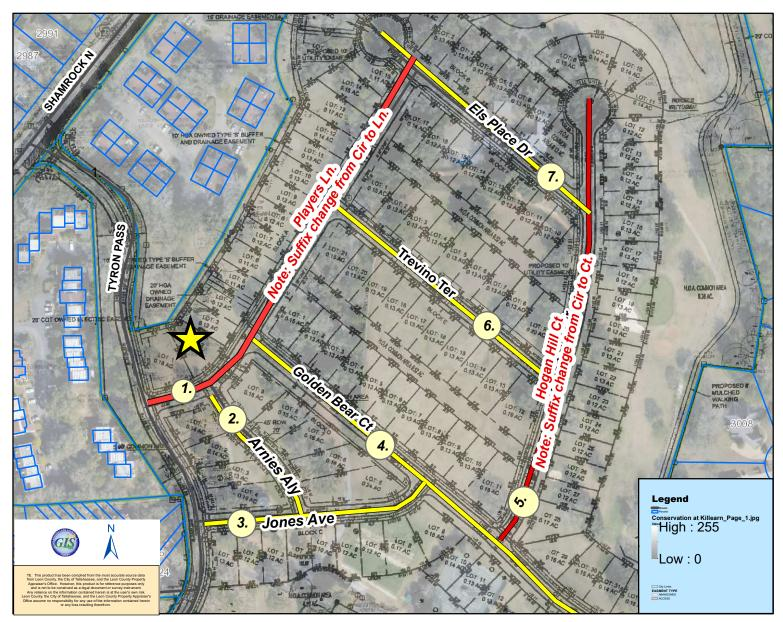
### Conservation at Killearn Located in Towhship and Section 11-03, 1N 1E

- Players Ln. To reflect the existing road alignment suffix changed from Cir. to Ln.
- 2. Arnies Aly.
- 3. Golden Bear Ct.
- 4. Trevino Ter.
- 5. Els Place Dr.
- 6. Hogan Hill Ct. To reflect the existing road alignment suffix change from Cir. to Ct.

All streets are public and paved. For street address ranges contact the City of Tallahassee Growth Managment Department at (850) 891-7100.



Drawn by Leon County Addressing Staff March, 2019 Renaissance Center 2nd Floor 435 N. Macomb St. Tallahassee, FL 3230, Phone: (850) 606-1300 Fax:(850) 606-1301 New Street Name Notification Map for The City of Tallahassee FL. Leon County Addressing Unit Department of Development Support and Environmental Management





Hammock at Oak Grove Located in Township and Section 14-07, 2N 1E

- 1. Knotted Pine Dr.
- 2. Castle Pine Dr.
- 3. Knotted Pine Ln.
- 4. Hickory Branch Trl.

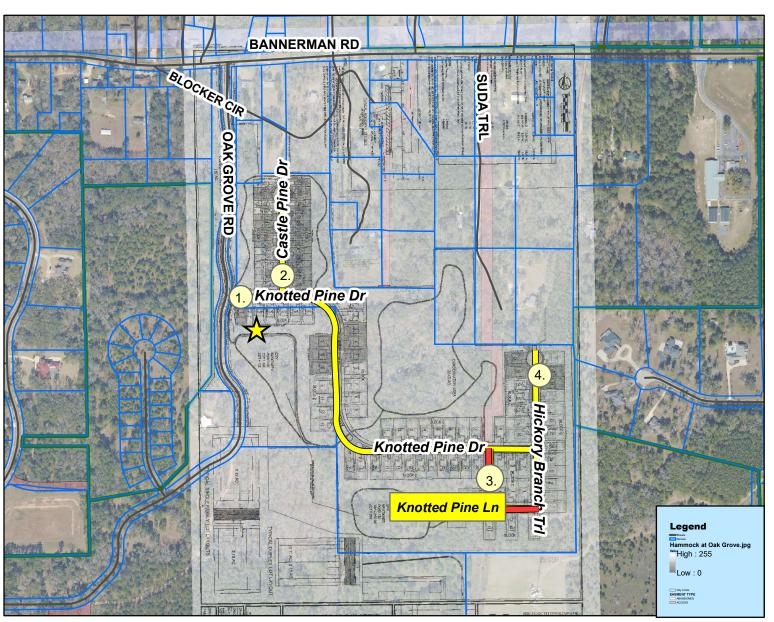
All streets are public and paved. For street address ranges contact the City of Tallahassee Growth Management Department at (850) 891-7100.



Drawn by Leon County Addressing Stafl March, 2019 Renaissance Center 2nd Floor 435 N. Macomb St. Tallahassee, FL 3230, Phone: (850) 606-1300 Fax:(850) 606-1301



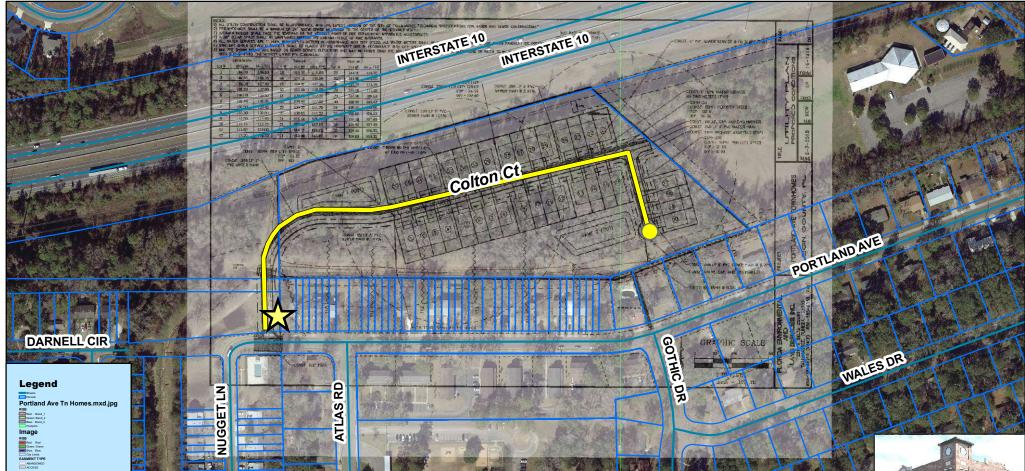
TE: This product has been completed from the most accurate source data from Lan-County (he Cliv) of Databases, and the Leo County Popperty Appraiser's Office. However, this product is for reference purposes only and is not be construct as a stepdidocament or survey instrument. Any reliance on the information contained herein is at the user's own risk. Leon County, the Cliv) of Talihatases, and the Leon County (here (b) of Talihatases, and the Leon County) the Cliv) of Talihatases, and the Leon County is clived to the term of te New Street Name Notification Map for The City of Tallahassee FL. Leon County Addressing Unit Department of Development Support and Environmental Management





# New Street Name Notification Map for The City of Tallahassee FL.

Leon County Department of Development Support and Environmental Management Development Services Division





TE: This product has been compiled from the most accurate source data from Leon County, the City of Taliahassee, and the Leon County Property Appraiser's Office. However, this product is for reference purposes only and is not to be construed as a legal document or survey instrument. Any reliance on the information contained herein is at the user's own risk. Leon County, the City of Taliahassee, and the Leon County Property Appraiser's Office assume no responsibility for any use of the information contained herein or any loss resulting therefrom. Portland Avenue Townhome Development Located in Township and Section 21-15, 1N 1W

**Colton Ct.** 

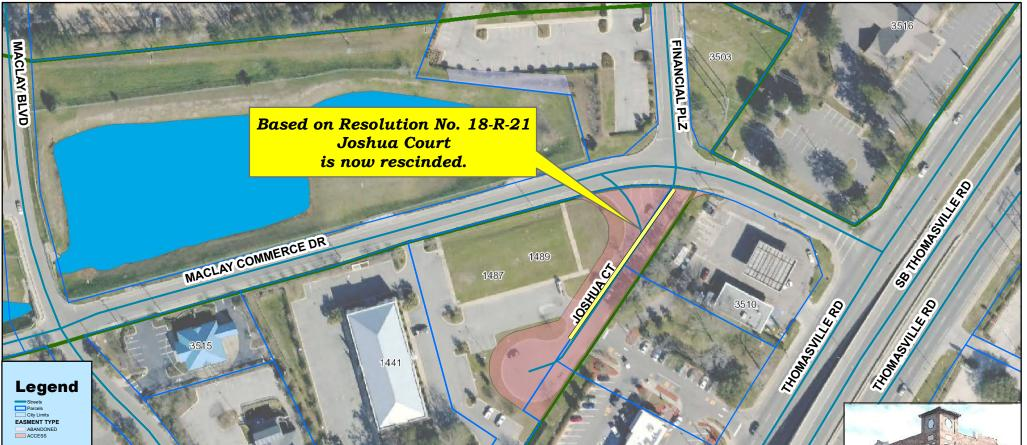
The street is public and paved. For the address range contact the City of Tallahassee Growth Management at (850) 891-7100.





# Rescinded Street Name Notification Map for The City of Tallahassee FL.

Leon County Addressing Unit Department of Development Support and Environmental Management





TE: This product has been compiled from the most accurate source data from Leon County. the City of Tallahasee, and the Leon County Property Appraiser's Office. However, this product is for reference purposes only and is not to be construed as a legal document or survey instrument. Any reliance on the information contained herein is at the user's own risk. Leon County, the City of Tallahassee, and the Leon County Property Appraiser's Office assume no responsibility for any use of the information contained herein or any loss resulting therefrom. Located in Township and Section 11-05, 1N 1E

Joshua Ct - Rescinded This street sign is to be removed by the appropriate government agency

Based on resolution No. 18-R-21 this road was abandoned and is rescinded effective immediately.

For information on the removal of this street sign contact the COT Sign Shop Division at 850 891-8200.





# Rescinded Street Name Notification Map for The City of Tallahassee FL.

Leon County Addressing Unit Department of Development Support and Environmental Management





TE: This product has been compiled from the most accurate source data from Leon County, the City of Tallahassee, and the Leon County Property Appraiser's Office. However, this product is for reference purposes only and is not to be construed as a legal document or survey instrument. Any reliance on the information contained herein is at the user's own risk. Leon County, the City of Tallahassee, and the Leon County Property Appraiser's Office assume no responsibility for any use of the information contained herein or any loss resulting therefrom. Located in Township and Section 41-13, 1S 1W

Zazu Dr- Rescinded

 Based on non-development of Woodville Condominiums (TSP070087) this street is rescinded effective immediately.
The street sign is to be removed by the appropriate government agency
For information on the removal of this street sign contact the COT Sign Shop Division at 850 891-8200.

